

## India Meteorological Department (Ministry of Earth Sciences)

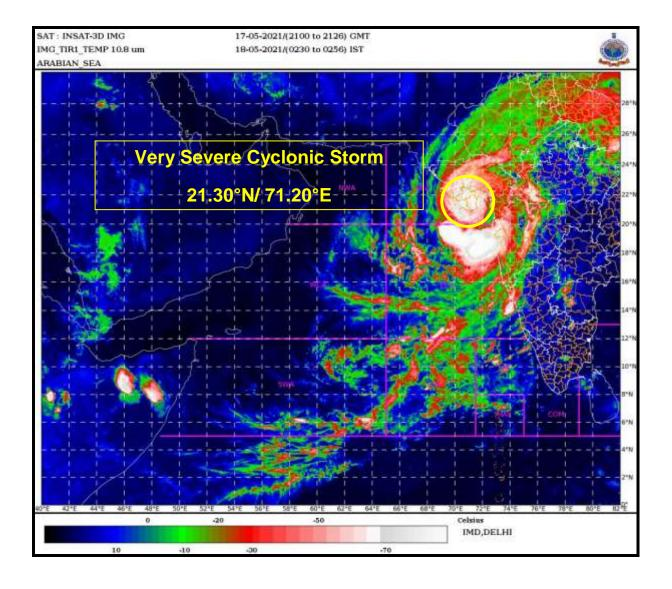
## HOURLY UPDATE ON EXTREMELY SEVERE CYCLONIC STORM '**TAUKTAE**' OVER NORTHEAST ARABIAN SEA

#### **BULLETIN NO. 17**

DATE: 18-05-2021 TIME OF ISSUE: 0330 HRS IST

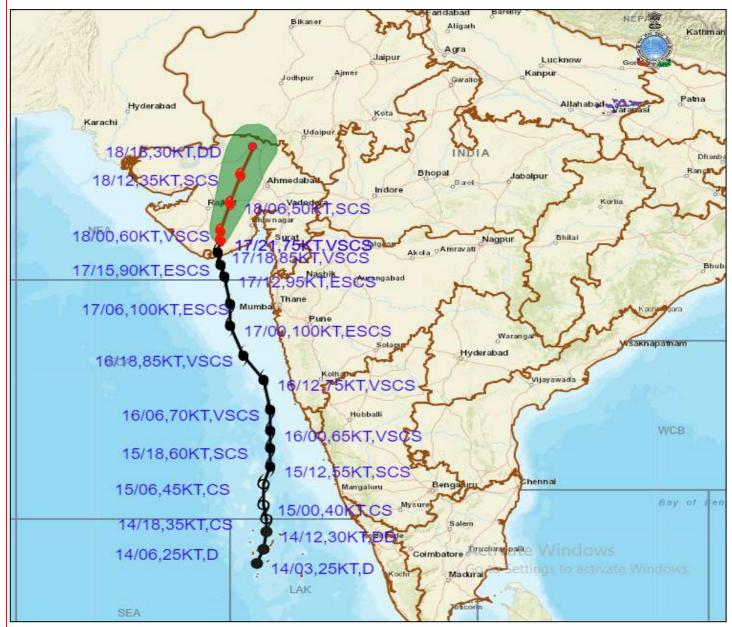
DATE/TIME (IST) OF	BASED ON 18-05-2021 (0230 HRS IST)
OBSERVATION	DAGLD GIV 10-03-2021 (0230 HIVS 131)
LOCATION LATITUDE/LONGITUDE	THE VERY SEVERE CYCLONIC STORM 'TAUKTAE' LAY CENTRED AT 0230 HRS IST OF 18 <sup>TH</sup> MAY 2021 OVER SAURASHTRA, NEAR LAT. 21.30°N AND LONG. 71.20°E, ABOUT 75 KM NORTH-NORTHEAST OF DIU AND 30 KM SOUTH OF AMRELI.  THE CYCLONE CONTINUES TO SHOW WEAKENING TREND.
CURRENT INTENSITY NEAR CENTRE	EYE IS DISORGANISING, WALL CLOUD IS WEAKENING. 130-140 KMPH GUSTING TO 155 KMPH
PAST MOVEMENT	VERY SEVERE CYCLONIC STORM 'TAUKTAE' MOVED NORTH WARDS WITH A SPEED OF 15 KMPH DURING PAST 06 HOURS.
FORECAST MOVEMENT AND INTENSITY	IT WOULD MOVE NORTH-NORTEAST WARDS AND WEAKEN GRADUALLY INTO A SEVRE CYCLONIC STORM BY TODAY MORNING.
FORECAST RAINFALL	LIGHT TO MODERATE RAINFALL AT MOST PLACES WITH HEAVY TO VERY HEAVY FALLS AT A FEW PLACES AND EXTREMELY HEAVY FALLS AT ISOLATED PLACES VERY LIKELY OVER GUJARAT REGION AND HEAVY TO VERY HEAVY FALLS & EXTREMELY HEAVY FALLS AT ISOLATED PLACES VERY LIKELY OVER SAURASHTRA ON 18 <sup>TH</sup> MAY. ISOLATED HEAVY TO VERY HEAVY RAINFALL ALSO LIKELY OVER KUTCH DURING THE SAME PERIOD.
FORECAST WIND SPEED (KMPH)	GALE WINDS SPEED REACHING 130-140 KMPH GUSTING TO 155 KMPH LIKELY TO PREVAIL ALONG & OFF GUJARAT COAST (AMRELI, BHAVNAGAR) JUNAGARH, GIR SOMNATH AND 120-140 KMPH GUSTING TO 165 KMPH OVER BHARUCH, ANAND, SOUTH AHMEDABAD, BOTAD, 90-100 KMPH GUSTING TO 120 KMPH OVER DEVBHOOMI DWARKA, JAMNAGAR, PORBANDAR, RAJKOT, MORBI, KHEDA DISTRICTS OF GUJARAT TILL 18 <sup>TH</sup>

	EARLY HOURS. GALE WINDS SPEED REACHING 80-90 KMPH				
	GUSTING TO 100 KMPH LIKELY TO PREVAIL ALONG & OFF				
	DADRA, NAGAR HAVELI, DAMAN, VALSAD, NAVSARI, SURAT,				
	SURENDRANAGAR, DISTRICTS TILL 18 <sup>TH</sup> EARLY HOURS.				
FORECAST STORM	TIDAL WAVE ABOVE ASTRONOMICAL TIDE IS LIKELY TO				
SURGE	INUNDATE COASTAL AREAS DURING NEXT 06 HOURS, AS PER				
	DETAILS BELOW:				
	ABOUT 2-3 METER (M) OVER ANAND & AMRELI, GIR SOMNATH,				
	DIU, BHAVNAGAR, 1-2 M OVER BHARUCH, SOUTHERN PARTS				
	OF AHMEDABAD, ABOUT 01 M OVER SURAT, NAVSARI,				
	VALSAD, AND 0.5 M OVER THE REMAINING COASTAL				
	DISTRICTS OF GUJARAT DURING NEXT 06 HOURS.				
FORECAST FOR	ISOLATED HEAVY RAINFALL LIKELY OVER NORTH KONKA				
	DURING NEXT 06 HOURS.				
COASTAL	GALE WIND SPEED REACHING 60-70 GUSTING TO 80 KMPH				
MAHARASHTRA	ALONG & OFF EXTREME NORTH MAHARASHTRA COAST AND				
	SPEED REACHING 50-60 GUSTING TO 70 KMPH ALONG & OFF				
	REMAINING PARTS OF NORTH MAHARASHTRA COAST DURING				
	NEXT 06 HOURS.				
REALISED WEATHER	WIND REPORTED AT 0230 HOURS IST OF 18.05.2021:				
	BHAVNAGAR: 74 KMPH AND AMRELI: 74 KMPH.				
GUJARAT & DIU	RAINFALL (IN CM REPORTED DURING 0830 HOURS IST OF				
	17.05.2021 TO 0230 HOURS IST OF 18.05.2021): SURAT- 5.6,				
	AMRELI – 6.4 AND BHAVNAGAR- 3.2.				





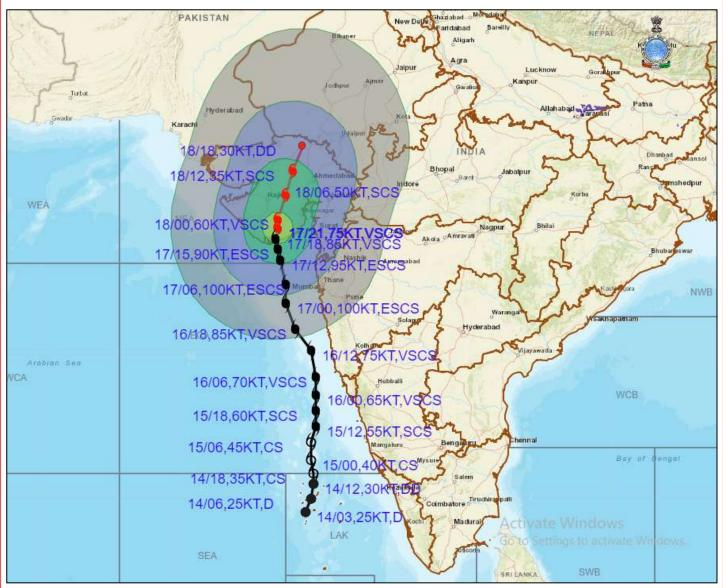
# OBSERVED AND FORECAST TRACK ALONGWITH CONE OF UNCERTAINTY OF VERY SEVERE CYCLONIC STORM "TAUKTAE" OVER SAURASHTRA BASED ON 2100 UTC OF 17<sup>TH</sup> MAY, 2021

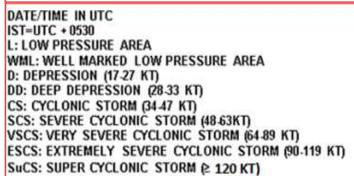






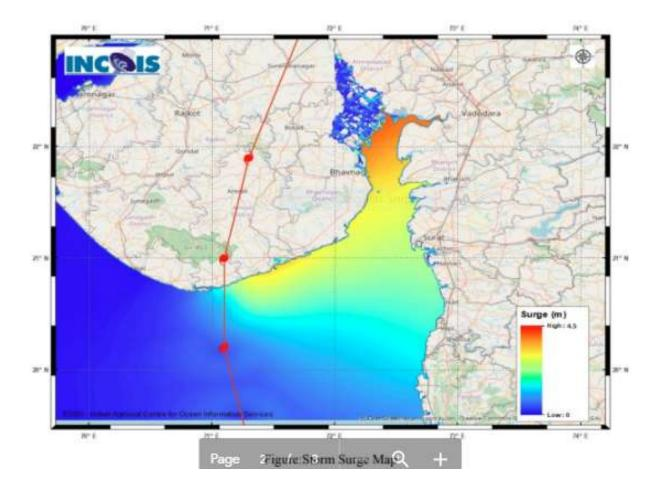
# OBSERVED AND FORECAST TRACK ALONGWITH CONE OF UNCERTAINTY OF VERY SEVERE CYCLONIC STORM "TAUKTAE" OVER SAURASHTRA BASED ON 2100 UTC OF 17<sup>TH</sup> MAY, 2021





LESS THAN 34 KT
34-47 KT
≥ 48 KT
OBSERVED TRACK
FORECAST TRACK
CONE OF UNCERTAINTY
OF MAXIMUM SUSTAINED WIND SPEED:
28-33 KT (52-61 KMPH)
34-49 KT (62-91 KMPH)
50-63 KT (92-117 KMPH)
<sup>3</sup> ≥ 64 KT (≥118 KMPH)

IMPACT OVER THE SEA					
MSW (knot/kmph)	Impact	Action  Total suspension of fishing operations			
28-33 (52-61)	Very rough seas				
34-49 (62-91)	High to very high seas	seas Total suspension of fishing operations			
50-63 (92-117) Very high seas		Total suspension of fishing operations			
≥ 64 (≥118)	Phenomenal	Total suspension of fishing operations			



STORM SURGE GUIDANCE FROM INCOIS BASED ON 0530 HRS IST OBSERVATIONS

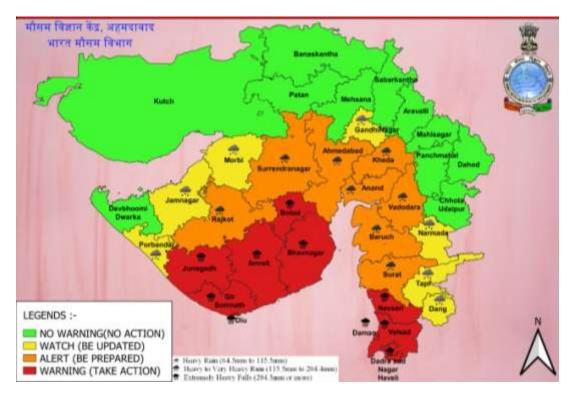
### STORM SURGE HEIGHT INFORMATION:

Open with 🔻

\* The below listed surge beights are over and above as

MANDAL/TALUK	DISTRICT	STATE / UNION TERRITORY	NEAREST PLACE OF HABITATION	STORM SURGE (m) *	EXPECTED INUNDATION EXTENT (km)
Khambhat	Anand	Gujarat	Mitli	3.0-4.5	Upto 9.15
Bhavnagar	Bhavnagar	Gujarat	Narbad	3.0-4.2	Upto 2.90
Rajula	Amreli	Gujarat	Patva	2.1-3.8	Upto 1.08
Mundra	Bhavnagar	Gujarat	Vadgam	3.5-3.7	Upto 1.36
Jafarabad	Amreli	Gujarat	Rohisa	1.9-3.5	Upto 0.23
Vagra	Bharuch	Gujarat	Harinagar	1.8-3.4	Upto 0.88
Mahuva	Bhavnagar	Gujarat	Gadhada	1.6-3.3	Upto 0.31
Talaja	Bhavnagar	Gujarat	Talaja	1.6-3.2	Upto 0.39
Bharuch	Bharuch	Gujarat	Kasva	1.9-3	Upto 0.19
Hanset Mahal	Bharuch	Gujarat	Kantiyajal	1.7-3	Upto 4.41
Olpad	Surat.	Gujarat	Vansva	2.1-2.7	Upto 1.16
Una	Junagadh	Gujarat	Una	0.8-2.7	Upto 0.56
Hazira	Surat	Gujarat	Hajira Ina (ina)	1.8-2.6	Upto 1.33
Chorasi	Surat	Gujarat	Bhimpor	0.8-2.5	Upto 2.31
Navsari	Navsari	Gujarat	Borsi	1.5-2.4	Upto 0.64
Gandevi	Navsari	Gujarat	Mendhar	1.9-2.1	Upto 1.26
Valsad	Valsad	Gujarat	Malvan	1.6-2.1	Upto 0.51
Daman	Daman	Duman and Diu	Daman	1.4-1.8	Upto 0.12
Umargam	Valsad	Gujarat	Umargam	1.6-1.7	Upto 0.21
Dahanu	Palghar	Maharashtra	Narpad	0.7-1.5	Upto 1.05
Palghar	Palghar	Maharashtra	Akkarputti	0.5-1.2	Upto 0.75
Diu	Diu	Duman and Diu	Diu	0.9-1.1	Upto 0.32
Vasai	Palghar	Maharashtra	Jalsar	0.6-1.1	Upto 1.13
Wada	Thane	Maharashtra	Juchandra	1.1-1.1	Upto 0.21
Borsad	Anand	Gujarat	Tithor	1.4-1.5	Upto 0.52
Alibag	Raigarh	Maharashtra	Ranjankhar Davali	0.3-0.9	Upto 1.90
Bombay	Mumbai City	Maharashtra	Greater Bombay	0.7-0.9	Nil
Kodinar	Gir Somnath	Gujarnt	Chhara	0.4-0.8	Upto 0.32
Panvel	Raigarh	Maharashtra	Gavhan	0.7-0.8	Upto 0.72
Uran	Raigath	Maharashtra	Jasai	0.7-0.8	Upto 2.40
Murud	Raigarh	Maharashtra	Borti	0.5-0.7	Upto 0.21
Dapoli	Ratnagiri	Maharashtra	Tadachakond	0.4-0.5	Upto-0.11
Mandangarh	Ratnugiri	Maharashtra	Danda	0.4-0.5	Nil

#### HEAVY RAINFALL WARNING FOR GUJARAT STATE TILL 0830 HOURS IST OF 18<sup>TH</sup> MAY



HEAVY RAINFALL WARNING FOR GUJARAT STATE FROM 0830 HOURS IST OF  $18^{\text{TH}}$  TO 0830 HOURS IST OF  $19^{\text{TH}}$  MAY



### WIND WARNING FOR GUJARAT STATE FROM $17^{\text{TH}}$ NIGHT TO $18^{\text{TH}}$ MAY NOON.

